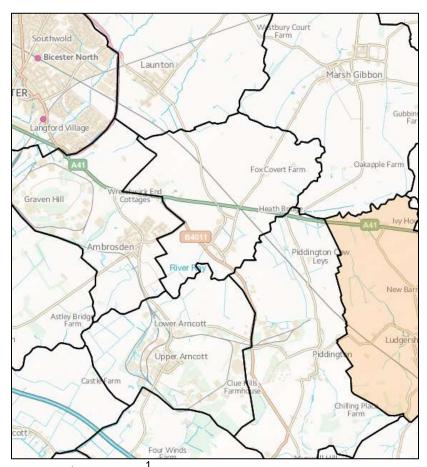


Launton cluster (Piddington, Arncott and surrounding area) – Community Profile: October 2017 update

Initial focus of this audit is Piddington, with other areas to follow

1. Map and Overview



Source: Ordnance survey

Overview

¹ https://www.ordnancesurvey.co.uk/election-maps/gb/#

Initially, this audit focuses on Piddington as this part of Launton ward shows up as relatively more deprived through lack of access to services, children and young people, and education and skills.

- This cluster of villages to the east of Bicester includes Launton and smaller villages including
 Piddington and Arncott and other nearby villages which are experiencing significant reductions
 in services. Each village has particular issues.
- Piddington is 4.5 miles southeast of Bicester, close to the border with Buckinghamshire.
- It is likely that the issues will span across other villages nearby such as Arncott and Blackthorn and is likely to also involve cross border work with Buckinghamshire.
- The population of Piddington parish at the time of the 2011 census was 370, 22% of the population was over 6, 32.6% of residents over 16 were qualified to Level 4 or above, 7.6% of households (23) did not have a car or van.
- The evidence for the situation in the area is from local questionnaires (Piddington report due Jan 2017), Parish Council minutes and contact with local people.

Social life

- Piddington is an active community but with very few community spaces.
- A lot of activity centres around the parish council and the village hall committee.

Parish Council

- Launton Parish Council has its own website at www.launton-pc.gov.uk Council meetings are normally held on the first Thursday of each month in Launton Parish Hall. The formal session starts at 7.30.
 - Anne Davies parish clerk: piddington.parish.clerk@googlemail.com

School

Launton Church of England Primary School. Bicester Road, Launton, Bicester, Oxfordshire. OX26 5DP. Telephone: 01869 253692

Post office /shop

Launton has both a Post Office and shop. The Post Office is located at Sherwood Close, Bicester 01869 252122. The Cost Cutter shop is at 36 Bicester Road, Oxford, OX26 5DQ.

Website

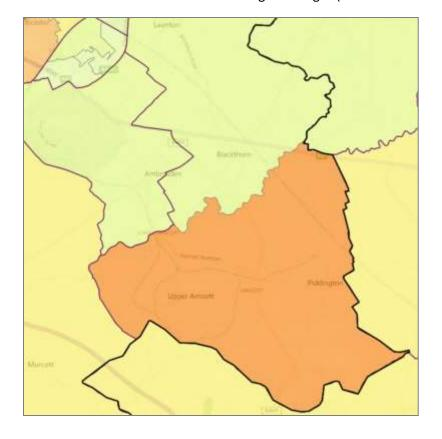
- www.facebook.com/piddingtonoxfordshire
- Twitter- @Piddingtonoxon
- http://www.piddingtonvillageoxfordshire.org.uk/parish-council.html
- https://www.facebook.com/Launton-Parish-Council-1738353776382256
- http://www.launton-pc.gov.uk/


Launton is a village and civil parish on the eastern outskirts of Bicester. King Edward the Confessor granted the manor of Launton to Westminster Abbey in 1065. The abbey surrendered the manor to the Crown when it was suppressed in the Dissolution of the Monasteries in 1540, but in 1542 the Crown granted Launton to the abbey's Dean and Chapter. Mary I restored the Roman Catholic Church in England and in 1556 Launton was surrendered to the Crown, who restored it to the reinstated Abbott and convent of Westminster. Elizabeth I restored the English Reformation again in 1560 Launton was surrendered to the Crown for a third time, who granted it to the Dean and Chapter. In 1649 the Commonwealth of England assigned Launton to Westminster School. In 1860 the lands of the Dean and Chapter of Westminster were vested in the Ecclesiastical Commissioners.

Launton Sports and Social Club	FB@LauntonSportsSocialClub
Bicester Road	Send Message
Launton	Call 01869 242007
Launton Parish Hall	Joan Packer
Bicester Road, Launton, Bicester, Oxon OX26	01869 241694 and 07903 610405
ODP	j.packer779@btinternet.com

2. Deprivation

There is one area of Launton ward which shows up as somewhat deprived relative to the rest of Oxfordshire. This area includes Arncott and Piddington villages (LSOA E01028500).





LSOA code (2011)	Index of Multiple Deprivation	Income	Employment
Launton cluster			
E01028500	4	8	7

	Education,			Barriers to	
	Skills and	Children and		Housing and	Geographical
LSOA code (2011)	Training	Young People	Adult Skills	Services	Barriers
Launton cluster					
E01028500	2	2	2	1	1

Index of Multiple Deprivation 2015 Deciles (where 1 is most deprived 10% of small areas - LSOAs)

3. Service overview

Children's Centre	Day Centre	Transport
Nearest service Bicester	Nearest service Bicester Health and Well-Being Centre	Service cut: T94 to Bicester and Oxford
		Alternatives being sought (see Section 7, below)

<u>Launton</u>

The Hummingbird Centre Grange Courtyard

Station Road

Launton

Bicester

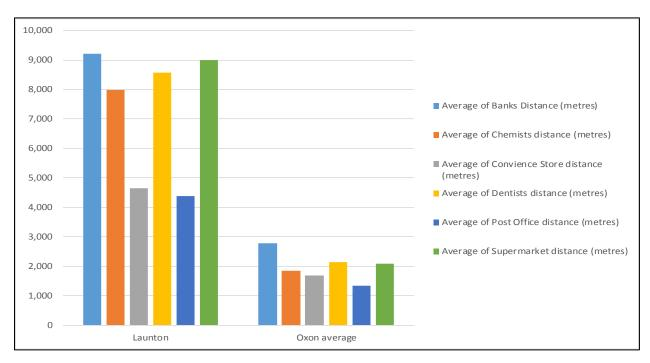
OX26 5DX

Tel: 01869 244 244 info@thehummingbirdcentre.org.uk

The Hummingbird Centre is a relaxed place for cancer patients, whatever stage throughout the cancer journey.

4. Distance to services

LSOA code (2011)	Post Office	Primary school	General store or supermarket	GP surgery
Launton cluster	FOST OTTICE	SCHOOL	supermarket	Gr Suigery
E01028500	3.54	3.63	2.05	7.17



SOURCE- Road distance to key services (km) in 2014 - IMD 2015 Barriers to Housing and Services Domain

5. Community assets

Name	Details
Piddington Village Hall	Well-used for many activities including the pop up pub and the weekly Pantry (café and community shop) and provides meeting space for several clubs and groups. The village hall requires extension
St Nicholas' Church	A focus of community activity
Launton Sports and Social Club	Large hall for hire which can seat 150 people so is ideal for most events.
Launton Parish Hall	Seated Capacity 100 Car park spaces 12. Built in 1930s. Single storey 2 toilets [one being for disabled use] Wood floor in main part of hall, kitchen to one side, storage for tables and chairs at back.

6. Community activity: overview

Group	Contact	Notes
The Pantry	Francesca Darby	Piddington market and coffee shop opens every week on Saturday. Twitter: @pidding_pantry
Regular fitness sessions		Piddington village hall - short mat bowls, exercise, pilates
Annual community apple pressing day		Since 2015, this was initiated as a result of community engagement in the Community Led Plan

Group	Contact	Notes
200 Club		
Launton Sports FC	Tweet @LauntonSportsFC	First Team play in the Oxfordshire Senior League Prem and Reserves in Division
Launton Sports & Social Club		2.
Bicester Road		
Launton		
Oxfordshire		
OX26 5DP		

7. Summary of key local issues

Transport is the key local issue. The T94 bus route provided a daily route to Bicester. The loss of this service has affected some people in the village significantly (a group used it weekly, particularly on Bicester market day) and alternative solutions have been sought. Community First has been in discussions with parish councillors to advise.

Piddington has decided not to use OCC's COMET bus service but is working with Buckinghamshire CC to make the community operated "Bernwood Bus" available to Piddington residents. The council has been trying to engage with three options:

- Stagecoach extending the X5 and service that goes to Bullingdon Prison to Piddington. This would add 4 minutes both ways for their bus which is a 25-minute walk down an unlit country lane
- Charlton Services extending the route of the 94 to include Piddington
- The Bernwood Community Bus a Bucks initiative which will service nearby villages. BCC is keen to promote cross boundary initiatives

Village Hall improvements are needed – Community First Oxfordshire advising. Funding for this has not yet been identified.

A play area for the older youngsters of the village is something the Parish Council have been endeavoring to establish for many years: investigations into a possible site are progressing.

Widnell Park and Playing Fields: PC is trying to regenerate the area both environmentally and for the community. Couple of successful grant applications which will start the clearance process and has enabled purchase of park furniture. Their next challenge is to raise approximately £5000 for green gym equipment (hoping to install by spring 2017).

Potential mitigation projects

Potential projects (from initial discussions with the parish council) are:

- Community transport
- School transport
- Village hall improvements
- Play area

Potential Piddington area community transport initiative

Finding a potential solution has involved liaison with other villages including one across the county border. CFO has met with local parish councillors and initiated a process to identify specific areas where links to various agencies might be of use.